Fit-For-Purpose geospatial information to secure land and property rights for all

Side event on Land Administration and Management Sixth Session Committee of Experts, 2 August 2016 Kees de Zeeuw, The Netherlands



Geospatial information for land administration and management

We need to act fast, cheap <u>and</u> good

We offer three kinds of service: **GOOD - CHEAP - FAST** <u>You can pick any two</u>

GOOD service CHEAP won't be FAST GOOD service FAST won't be CHEAP FAST service CHEAP won't be GOOD

Land and property rights for all

- Data management and standards
- Methods
- Tools and infrastructure
- Best practices and indicators
- Organisation, leadership & finance







WW.GIM-INTERNATIONAL.COM mares

SUE 4 • VOLUME 30 • APRIL 2016

Collaborating on Solutions for Land Governance Issues

DEVELOPING THE NAMIBIAN NATIONAL SPATIAL DATA INFRASTRUCTURE

LAND GOVERNANCE IN RWANDA

GIM INTERNATIONAL SUMMIT: OUTCOMES & PRIORITIES





KEY PRINCIPLES







opportunities for updating, upgrading and

improvement

JN-GGIM



Spatial Framework: Aerial imageries country wide Participatory field adjudication Incremental improvement Continuum of accuracy

Fit-For-Purpose Land Administration

Legal Framework: Enshrine FFP approach in law Secure all land rights for all Human rights, gender equity Continuum of tenure – STDM Institutional Framework: Holistic, transparent & cost effective Sustainable IT-approach Ongoing capacity development Continuum of services

United Nations Committee of Experts on Global Geospatial Information Management

ggim.un.org Methods (Fit for Purpose, VGGT)

Boundaries

Visual boundaries

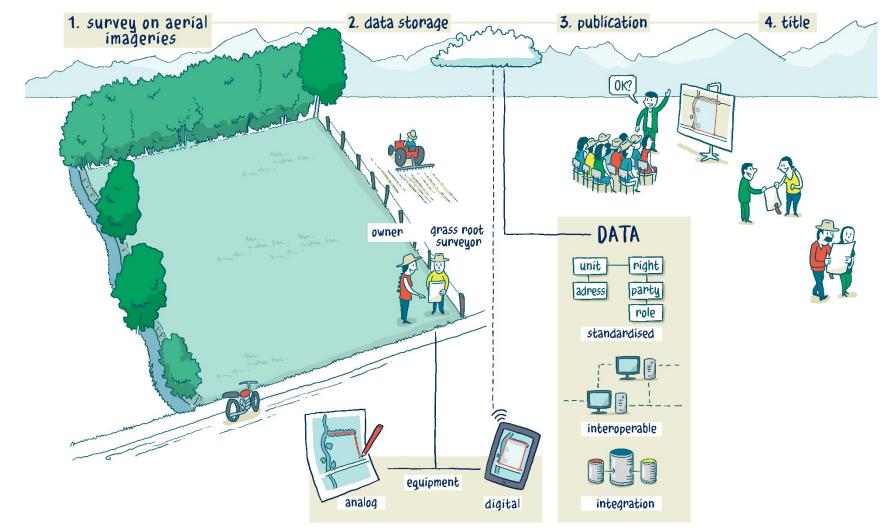
UN-GGIM



Fixed boundaries



HOW? tested in the field



United Nations Committee of Experts on Global Geospatial Information Management

UN-GGIM

Land Rights Land Purpose **Right holders** Spatial units Acquisition Recordation Methods Criteria: Quality, cost, time Requirements: standards (LADM), Software, Capacity

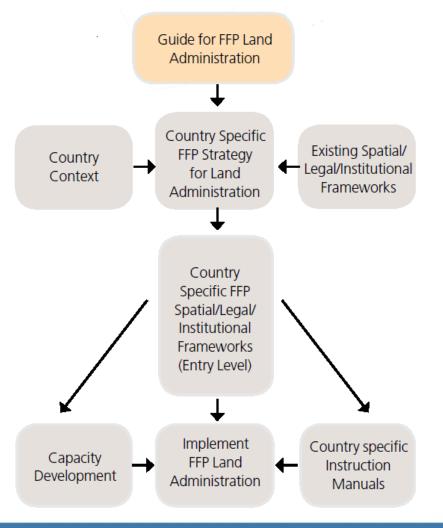
> United Nations Committee of Experts on Global Geospatial Information Management

JN-GGIM

Country implementation



UN-GGIM




Example 1

Colombia: Paper









Example 2

Colombia: App









UN-GGIM



United Nations Committee of Experts on Global Geospatial Information Management

Guiding principles



The authors: Stig Enemark, Robin McLaren and Chrit Lemmen

JN-GGIM

REPORT 2/2016



FIT-FOR-PURPOSE LAND ADMINISTRATION

GUIDING PRINCIPLES FOR COUNTRY IMPLEMENTATION

Download the book at www.gltn.net

SECURING LAND AND PROPERTY RIGHTS FOR ALL